


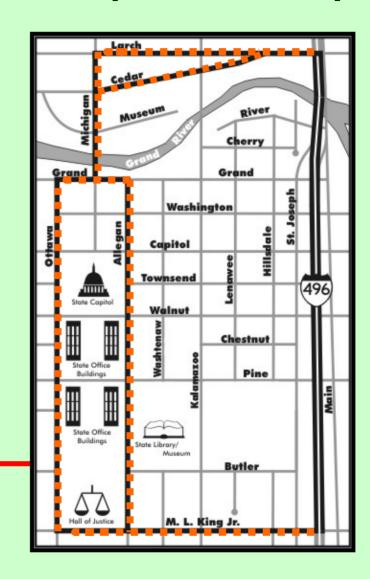
Presentation to Stakeholders

What is the Capitol Loop?

Established in 1986 as one of several elements intended to create and enhance historic, cultural, educational, recreational and economic opportunities for visitors, businesses and residents in the Capitol Complex area.



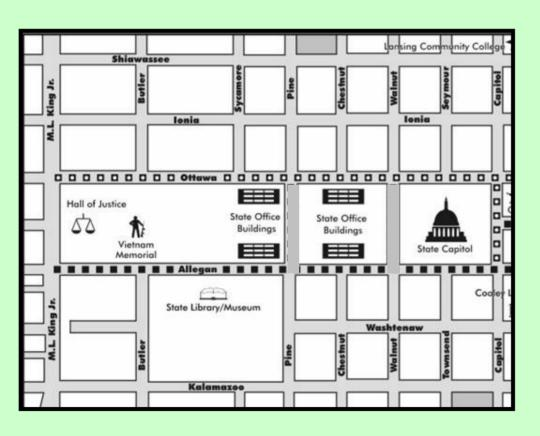
What is the Capitol Loop?





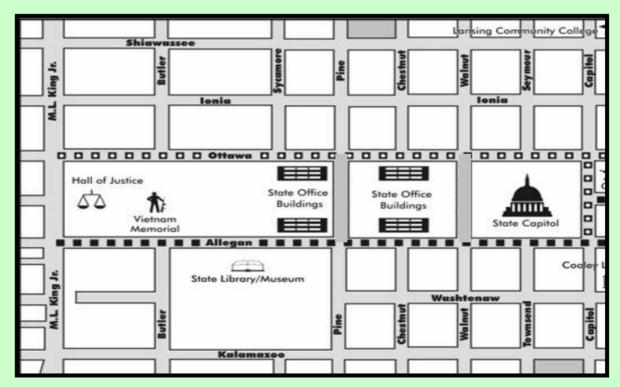
- Late in 2003, MDOT and the City of Lansing reached an agreement to scale back the original Capitol Loop project.
- In 2004/05 work will take place between Capitol Ave. west to MLK Jr. Blvd. only.
- East of Capitol Ave., and other areas around the downtown core, the City of Lansing is devising a plan to do repairs over a 16-year time frame



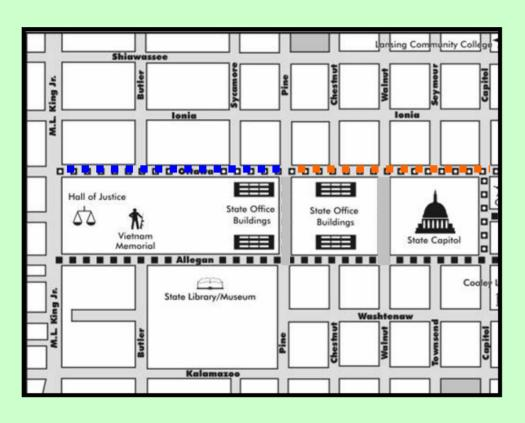


- Reconstruct
 Pavement & Curbs
- Streetscape
- Combined Sewer
 Overflow Separation
- Utility Reconstruction/ Relocation

- 2 year (+) project
- Staged Construction
- Detours



2004 Construction Work

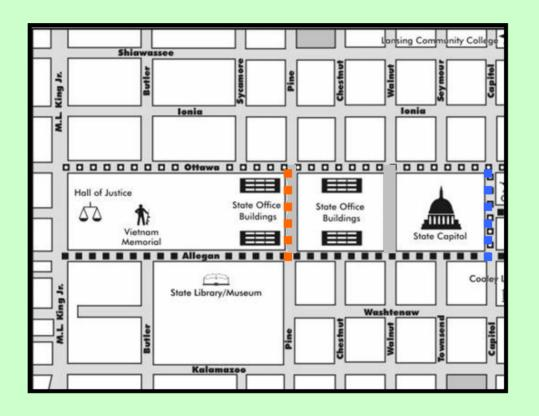


Ottawa Street: road closed to thru traffic; local access maintained.

- Between Capitol Ave.
 and Pine Street April 5
 to July 31(estimated)
- Between Walnut St.
 and MLK Jr. Blvd. July
 31 to Oct. 24(estimated)

2004 Stage Area:

□ □ □ □ □



Pine Street: road closed to thru traffic; local access maintained.

 Between Allegan St. and Ottawa St. – Spring to Sept. 15(estimated)

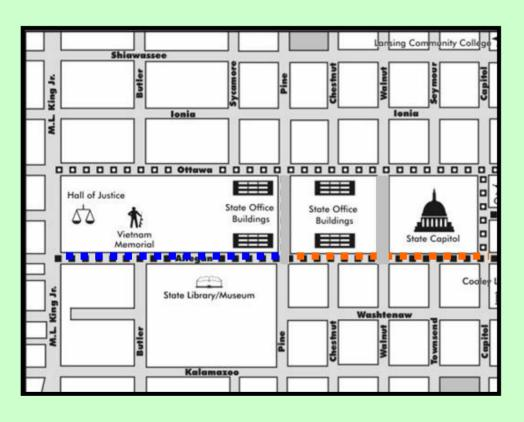
Capitol Avenue: Maintain a minimum of one lane.

Between Allegan St. and
 Ottawa St. – May 3 (no earlier) to June
 30.(estimated)

2004 Stage Area:

□ □ □ □ □

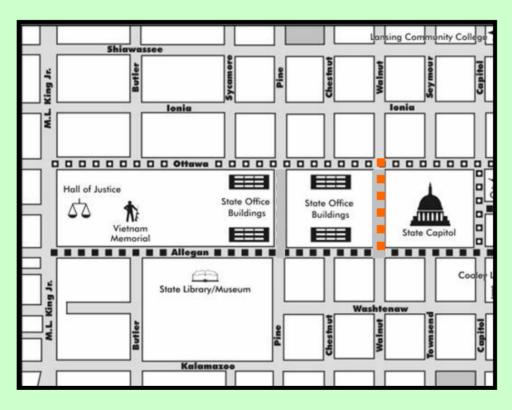
2005 Construction Work



Allegan Street: road closed to thru traffic; local access maintained.

- Between Pine St. and MLK Jr. Blvd. – April 4 to June 30.(estimated)
- Between Pine St. and Capitol Ave. – June 30 to Sept. 30.(estimated)

2005 Stage Area: ■ ■ ■ ■ ■

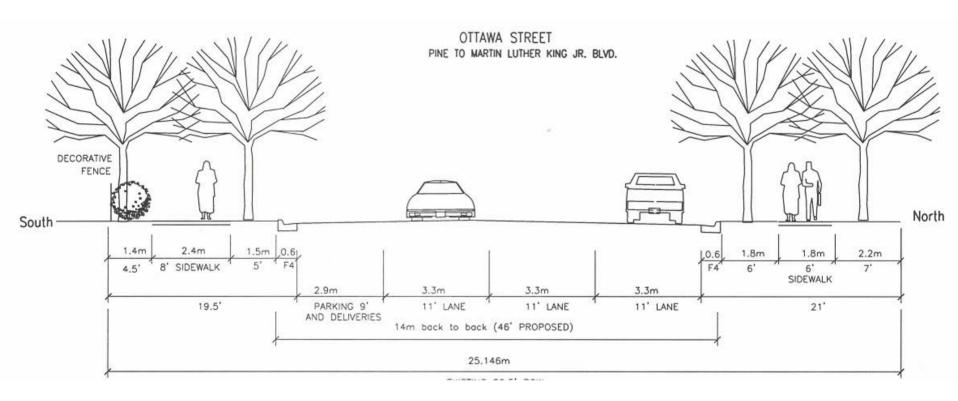


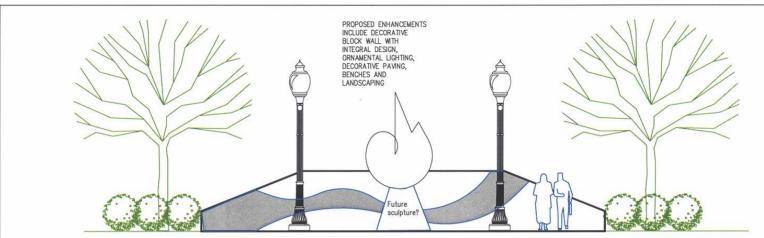
Walnut Street: road closed to thru traffic; local access maintained.

Between Allegan St.
 to Ottawa St. – July 1,
 2005 to September 30,
 2005 (estimated)

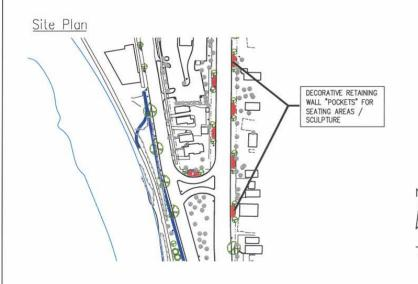
2005 Stage Area: ■ ■ ■ ■ ■

Streetscape for 2004/2005





Typical Elevation



Example



Pocket Walls to be similar to existing Board of Water and Light improvements

ATTACHMENT B, Part A (MDOT)

| (C. 13 KE 10187 | EMDOT | CAPITOL LOOP | | ENHANCEMENT | GRANT APPLICATION | | N | ı | |
|--|--------------|--------------|-----|-------------|-------------------|-------------|--------|---------------|--|
| CAPITAL CONSULTANTS LAMEING, ME 40004- | | 8-10-00 | NTS | 33014 | JOB NO. 53145 | DESIGN UNIT | R.O.W. | NO. CONST. | |

 Mitigate Impacts of Construction

 Keeping Downtown Lansing Open for Business!



Action Item #1

Produce Printed Materials

- Brochures
- Visor Cards
- Posters
- Mail Inserts

Action Item #2

Establish a Project Website


- Updated Info
- Comments & Questions



Action Item #3

Establish a Project
Specific Customer
Service
Representative





Action Item #4

Conduct Stakeholder Meetings

- This Group
- On Request Meetings & Presentations

Capitol Loop Construction Project

Comments

Questions

Feedback

Ideas





For More Information...



Lansing Transportation Service Center 1019 Trowbridge Road East Lansing, MI 48823

(517) 324-2260